

Riparian Advocacy

Larry Ames

Larry@L-Ames.com

April 17, 2015

Balance

- Need a balance between Man and Nature: a balance for development:
 - ▶ Without development, we wouldn't have a city to live in
 - ▶ Without <u>proper</u> development, we won't have a <u>livable</u> city to live in.
- We, the public, through our advocacy, help balance the pressure of development

Channelized creeks



Culverts

Creeks were sacrificed — "buried alive" — back when "Cars are King"

"Out of sight, out of mind"


"double barrel concrete box culvert. Each barrel is 17 feet high and 22.6 feet wide."



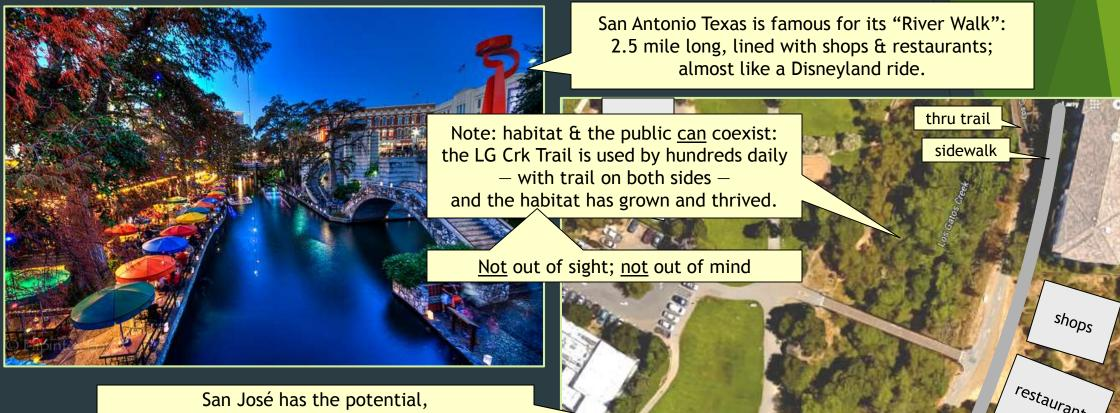
We can "Dream big"



San José has the potential, but we should do it "San José style" San Antonio Texas is famous for its "River Walk": 2.5 mile long, lined with shops & restaurants; almost like a Disneyland ride.



We can "Dream big"



San José has the potential,
but we should do it "San José style"
— wild and natural in the middle,
trails along the sides,
with amenities and attractions on the borders

San José may have less water in the river, but we have many more miles of trail and many opportunities

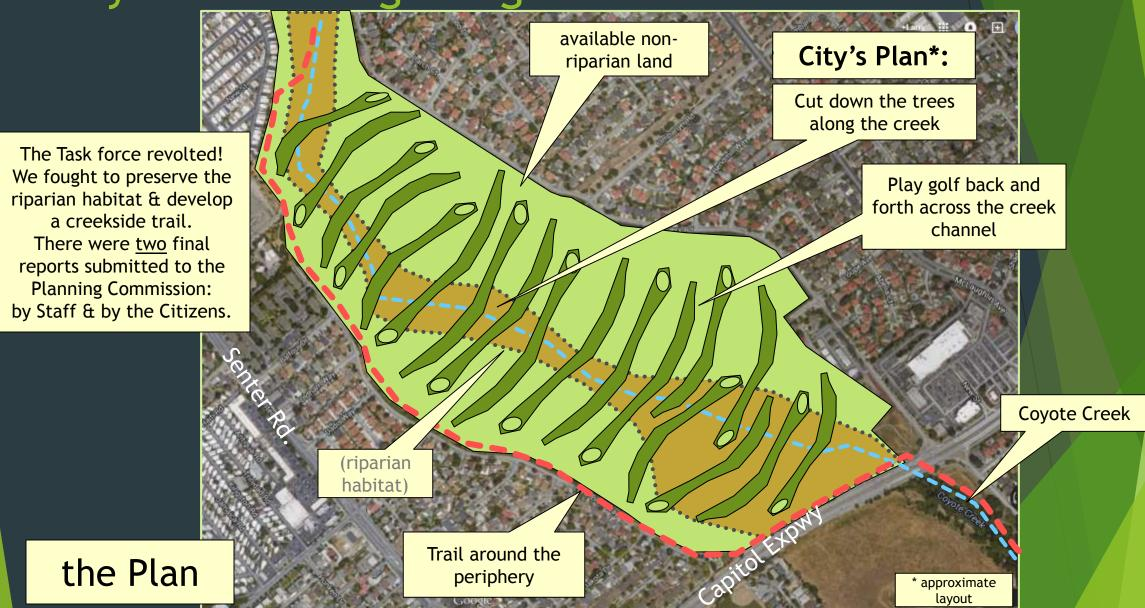


Coyote Crk Long-Range Land Utilization Task Force

1990

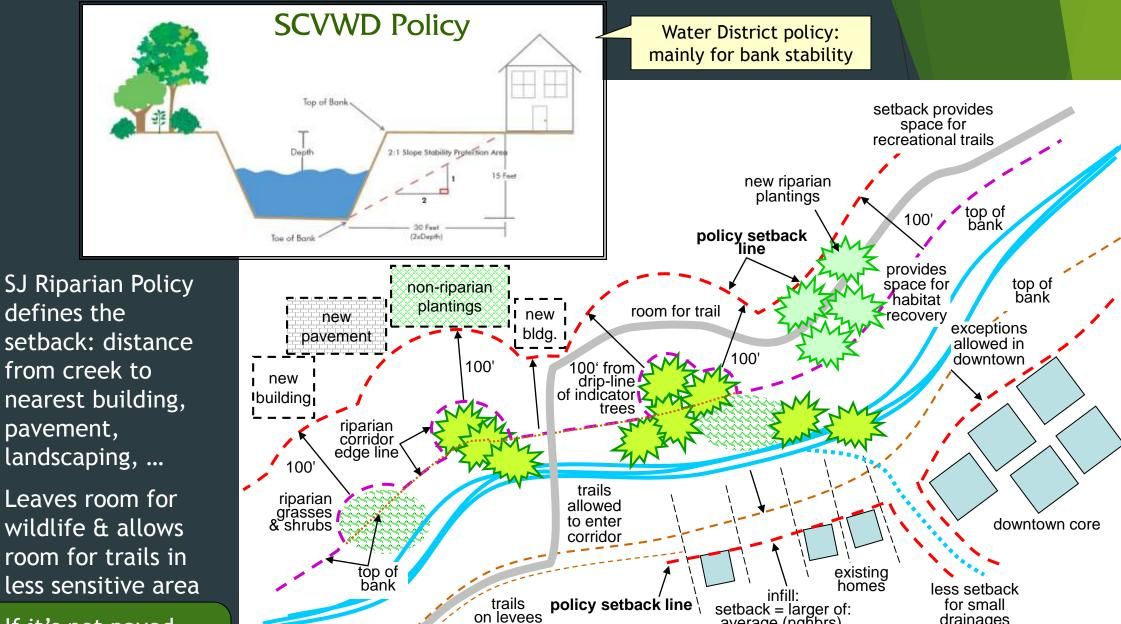


Coyote Crk Long-Range Land Utilization Task Force



Coyote Crk Long-Range Land Utilization Task Force





for small

drainages

setback = larger of:

average (nghbrs), and 50'


(30' in urban infill)

San Jose's Riparian Corridor Policy Setback (1999)

Leaves room for wildlife & allows room for trails in less sensitive area

If it's not paved over, the land can be restored...





making plans



at the County Board of Supervisors





at the LG Creek Streamside Park Cmte.





Los Gatos Creek Urban Stream Restoration Project:

Dept. of Water Resources:

- Earle Cummings
- Sara Denzler

Santa Clara Valley Water District:

- Kay Whitlock
- Sue Tippets
- Larry Wilson

Willow Glen Neighborhood Assoc.:

- · Tiralisa Kaplow
- Madeleine Randal

Santa Clara County:

• Lisa Killough

(see www.WGBackfence.net/arcata.htm)



WILLOW GLEN NEIGHBORHOOD ASSOCIATION • P. O. Box 7706, San Jose CA 95150 / (408) 294-WGNA




"Groundbreaking"











"Planting"









"After"







Examples of Developments along Riparian Corridors

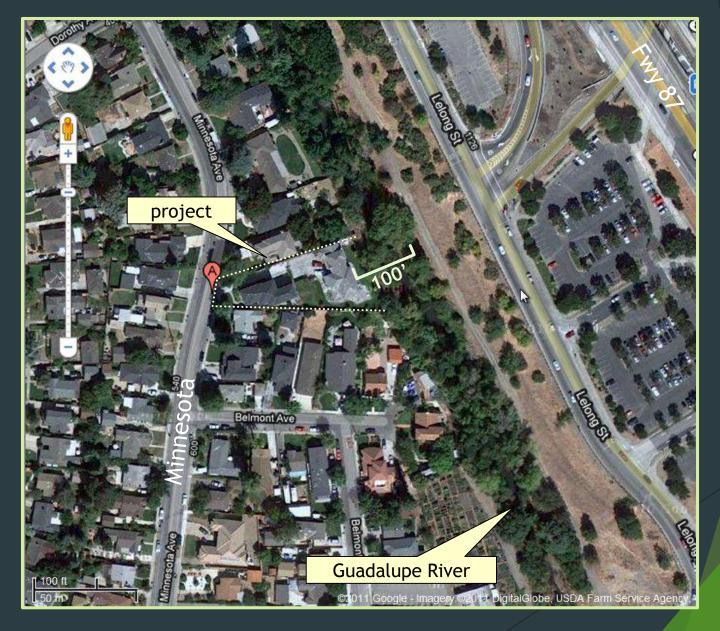
- San José's "Riparian Corridor Setback Policy" is technically just a set of "guidelines" rather than actual enforceable code.
- "Development" is not "bad" we wouldn't have a city without it! but developers are often under pressure to maximize profits and sometimes hire lobbyists to "push the limits" in the attempt to squeeze more units on the parcel.
- Lobbyists sometimes cite prior cases: "you let that project be approved with those setbacks, why should we have to do better?"
- Let's look at a couple of them...

Approved Riparian Setbacks in San Jose

Project File Number	Location	Riparian Setback
PDC01-097	West Ct./Silver Creek	20 feet*
PDC96-010	Sharon Drive/Calabazas Creek	25 feet
PDC00-125	Hampton Falls/Guadalupe River	25 feet*
PDC04-064	Almaden Exp./Guadalupe Creek	30 feet*
PDC03-094	S. 12 th Street/Coyote Creek	30 – 100 feet
PDC03-064	Minnesota Rd./Guadalupe River	30 feet
PDC04-028	Malone Rd./Guadalupe River	40 feet
PDC03-071	Auzerais Ave./Los Gatos Creek	40 feet
PDC02-104	Mabury/King Rd./Penitencia Creek	<50 feet
PDC00-022	King Rd./Penitencia Creek	50 feet
PDC99-005	San Felipe Rd./Thompson Creek	50 feet
PDC02-046	Santa Clara St./Los Gatos Creek	50 feet
PDC04-112	Hervey Lane/Guadalupe River	62 feet*
PDC98-005	Pfeiffer Ranch Rd./Alamitos Creek	75 feet
PDC02-025	Foxworthy Ave./Guadalupe River	75 – 100 feet

^{*} Discretionary Alternate-Use Policy used for GP Conformance

PDC03-064 - 586 Minnesota





PDC03-064 - 586 Minnesota


- In-fill on existing single-family lot
- Maintains same 30' setback as adjacent parcels
- Nothing special
- Does 30' in-fill setback apply only downtown, or in any urban in-fill? (What in SJ is not "urban infill"?











view of creek: habitat worth saving



view from other side of creek: riparian habitat

At least they didn't put the creek in a pipe.


- Virtually no setback
- Invasive Exotics
- No room for creek bank erosion
- Doesn't accommodate planned flood-control channel modifications
- Damages a viable riparian habitat



PDC03-071 - Auzerais



PDC03-071 - Auzerais



PDC03-071 - Auzerais

- Developer removed existing hardscape
- Planted native riparian landscaping
- Developed Recreational Trail
- Preserved Historic Structure (water tower)
- Rustic fence defines setback
- Nearly 100' in places, even in urban core

- Less than 100' setback over much of the length
- Used as "precedence" for exemptions from policy



PDC04-112 - Falcon Place

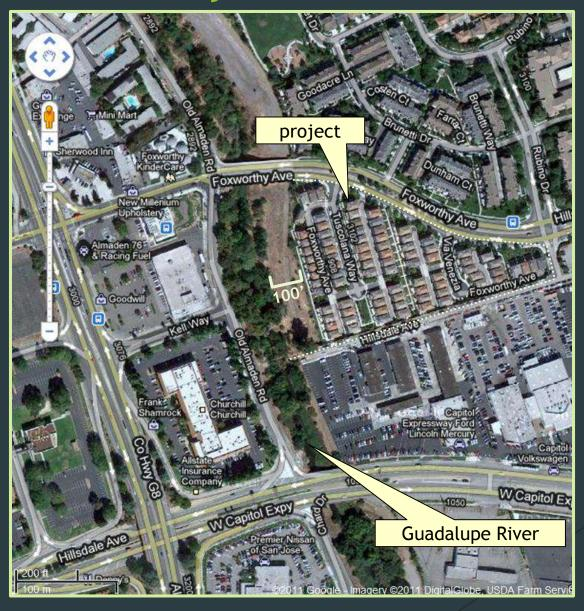



PDC04-112 - Falcon Place


- Provides100' setback from hardscape, in urban core
- Provides trail connection

Non-riparian landscaping (totlot playground) within 100' setback









- Undisturbed riparian habitat
- Protected from residents by fence
- Wide expanse separates development from habitat
- Remarkable improvement from the upstream neighbor (a car dealership)

Why was this cited as an exemption?
Was perhaps one lone tree within 100' of the development?



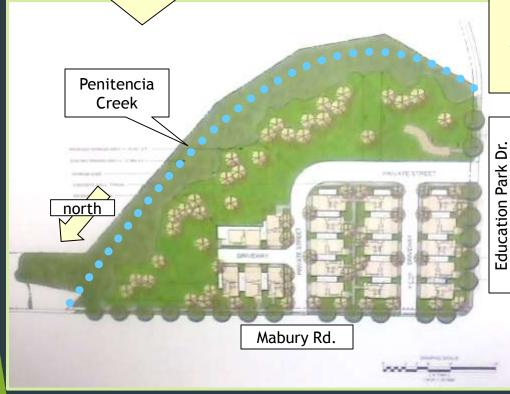
Win some, lose some

Developer claimed the previous use (a parking lot for the business) was just as close to the creek. (But wildlife could cross pavement at night, whereas fenced-off yards with dogs are always there.)

Developer originally planned for more units, some closer to the creek. The Environmental community fought, and the developer resized & reconfigured.

a "win", but lots of work, and the developer lost money in the delay.

A firm policy would be better for all sides.





Next steps

- San José has reaffirmed and reinforced the Riparian Corridor Setback Policy in the recent General Plan Update ("Envision 2040").
- \triangleright The Policy still needs to be "codified" converted into enforceable ordinance language.
 - "Rules Committee" has scheduled Staff to take the first steps starting in June
 - Likely to be long process, and will require constant public participation and oversight "the Devil is in the details".
- Meanwhile, each new project has to be evaluated to assure it shows proper respect for the creekside habitat.

- Get involved!Groups. Yahoo.com& search on "riparian"
- Respect & Enjoy our creeks & streams!

